



CO-LAND

Teaching integrated planning and design for coastal landscapes

A European Online Classroom
Lessons learnt from a three years

Strategic Partnership Project Friday, 31st of July, 2020





















Small organisational note



14 50 – 15 20: Moderated parallel sessions			
Α	Teaching across institutional boundaries	Ellen Fetzer,	
В	Enhancing meaningful learning in virtual teams	Friedrich Kuhlmann, Olaf Schroth	
С	Coastal landscapes as a global challenge	Didier Vancutsem, Igor Sirodoev	
D	Integrated planning + design for coastal landscapes	Ingrid Schegk, Jeroen de Vries Gabriel Pascariu Antonio Acierno	

- >>> Add the ID of your session as prefix to your name
- >>> ID-your name
- >>> participants >>> your name >>> change name























Agenda for today



Time	Topic	Speaker(s)		
14 00 – 14 10	Welcome and introduction	Claudiu Runceanu		
Part 1: Presentation of the CO-LAND project outputs				
14 10 - 14 20	The COL-AND Online Course	Ellen Fetzer		
14 20 – 14 30	Highlights from CO-LAND Intensive Programmes	Former IP Hosts		
14 30 – 14 40	The CO-LAND Guidance Report	Ingrid Schegk		
Part 2: Moderated parallel sessions				
14 50 – 15 20	Teaching across institutional boundaries	Ellen Fetzer		
	Enhancing meaningful learning in virtual teams	Friedrich Kuhlmann, Olaf Schroth		
	Coastal landscapes as a global challenge	Didier Vancutsem, Igor Sirodoev		
	Integrated planning + design for coastal landscapes	Ingrid Schegk, Jeroen de Vries Gabriel Pascariu Antonio Acierno		
15 20 – 15 30	Conclusions and outlook			






















Welcome note



from the project coordinating institution **Ion Mincu University** for Architecture and Urbanism in Bucharest





















What is CO-LAND?



Inclusive **co**astal **land**scapes:

Activating green and blue infrastructure for sustainable development of the urban-land interface

An ERASMUS+ Strategic Partnership with three years EU funding coordinated by Ion Mincu University for Architecture and Urbanism in Bucharest.

http://www.coland.eu

























Why are we doing this?





















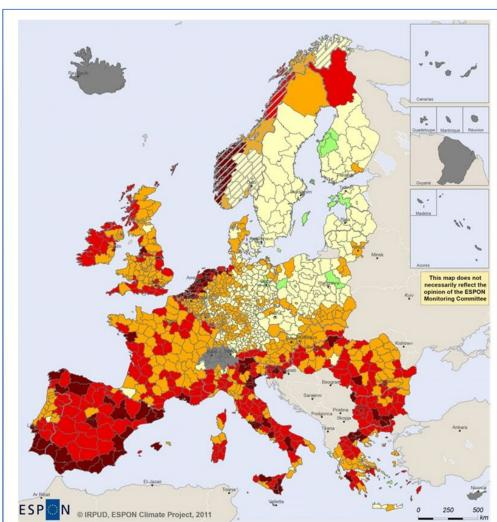






Coastal Landscapes are at risk





Aggregate potential impact of climate change

Highest negative impact (0.5 - 1.0)

Medium negative impact (0.3 < 0.5)

Low negative impact (0.1 < 0.3)

No/marginal impact (>-0.1 < 0.1)

Low positive impact (-0.1 >-0.27)

No data

Reduced data

Aggregate potential impact of climate change on Europe's regions. In this map, the potential physical, social, economic, environmental and cultural consequences of climate change on natural and human systems are aggregated.

Source: ESPON, 2011























The world:...half of the population living in cities with over 100,000 inhabitants are within 100 km from the coast.

Barragan et al, 2015, Analysis and trends of the world's coastal cities and agglomerations







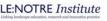










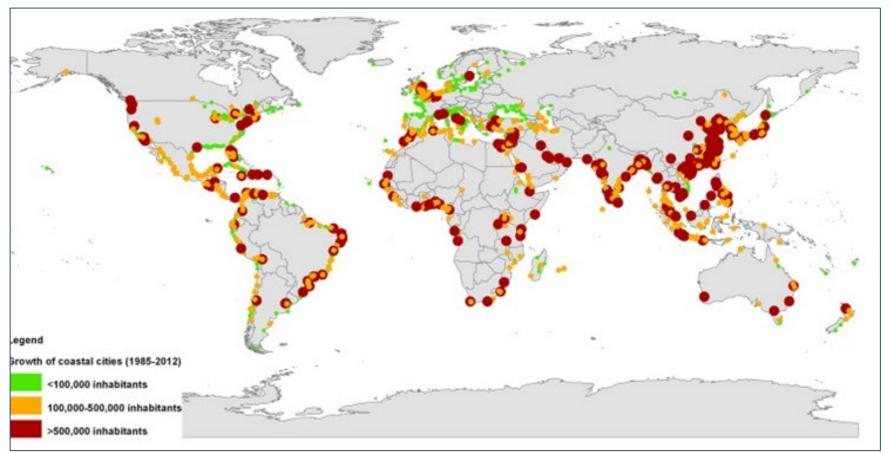




Co-funded by the Erasmus+ Programme of the European Union

Growth of Coastal Cities Agglomerations between 1985 and 2012 worldwide





The increase in urban population is grouped into three ranges: Cities that have grown less than 100,000 inhabitants, cities that have grown between 100,000 and 500,000 and cities that have grown more than 500,000 inhabitants.

Barragan et al, 2015, Analysis and trends of the world's coastal cities and agglomerations





















17 goals to transform our world






































"All countries and all stakeholders, acting in collaborative partnership, will implement this plan." Transforming our world: the 2030 Agenda for Sustainable Development, United Nations 2015

Visual Source: UN Communication Material













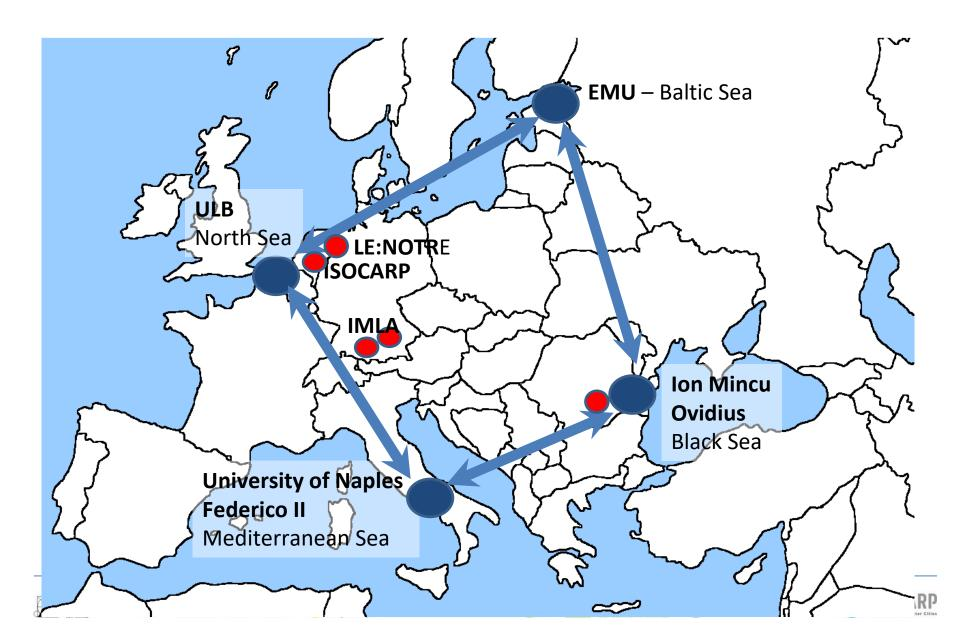








The CO-LAND Partnership





Your CO-LAND Team





COLAND Team at the second consortium meeting in Estonia, November 2018

















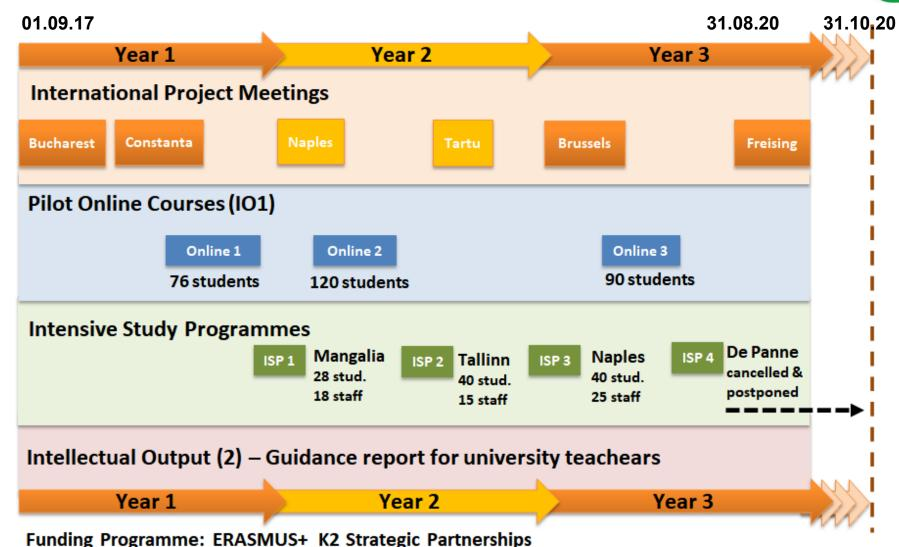






Our project journey



























The CO-LAND Online Course



























Main CO-LAND Learning Goals



- Understand the multiple layers of coastal landscapes
- Assessing risks and potentials of a multipolar system
- Prioritise and set goals
- Translate your goals into a strategy
- Translate the strategy to the territory
- Design and visualise what it means in the landscape
- Visioning new partnerships and value streams















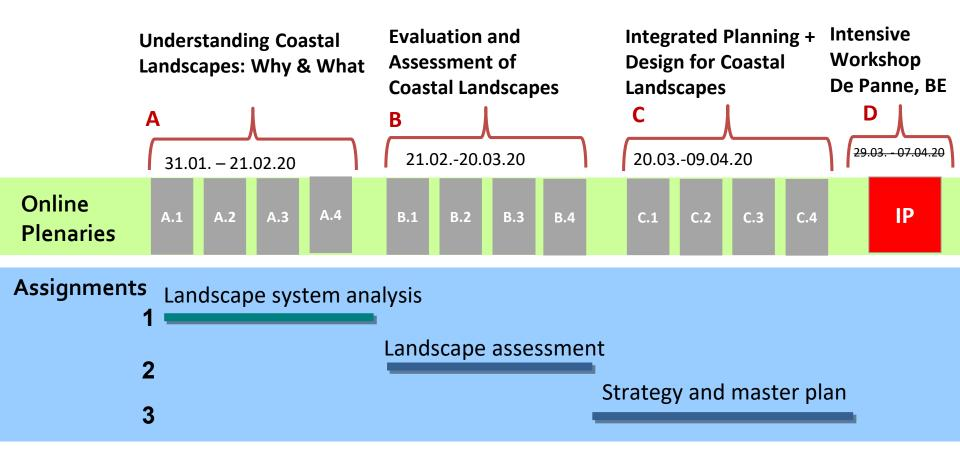






The CO-LAND seminar model





Constructive alignment: seminar participants develop their cases iteratively in parallel to the thematic lectures. These inputs are linked to the respective chapters of the case study template. Two interim and one final presentation allow for formative and summative assessment.

















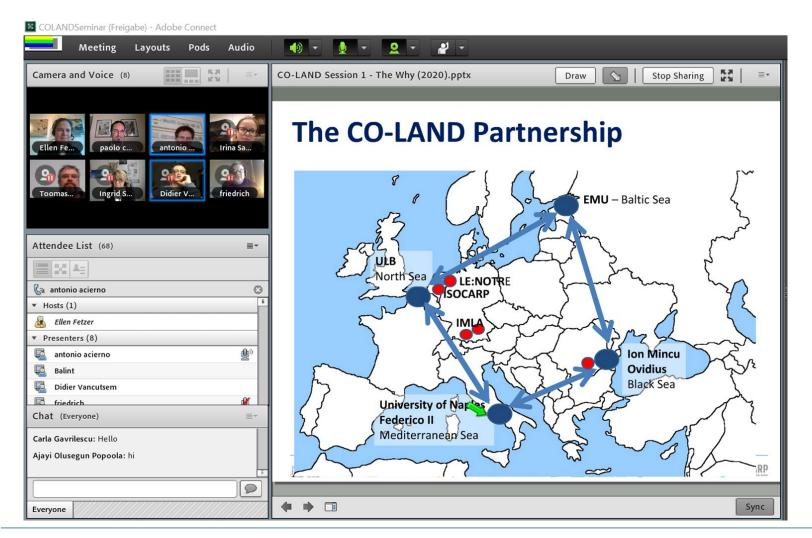








Teaching and learning across boundaries

























Teaching and learning across boundaries





















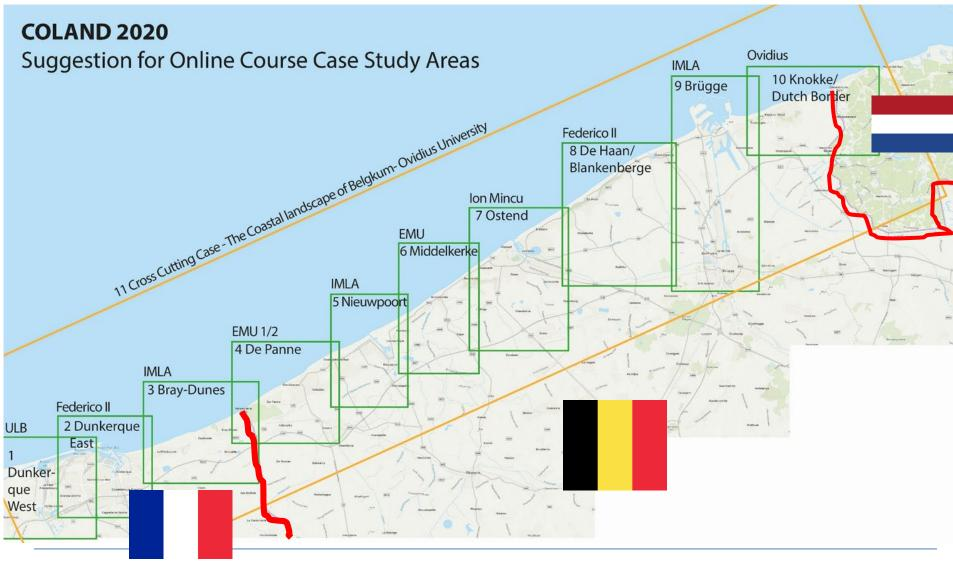






Case study distribution 2020





















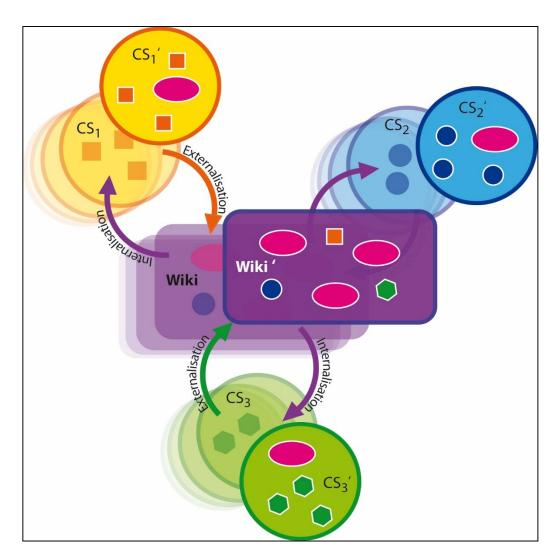






The role of the seminar wiki





Model of the co-evolution of knowledge adapted from Cress and Kimmerle (2008: p. 110) and Moskaliuk (2008: p. 62).





















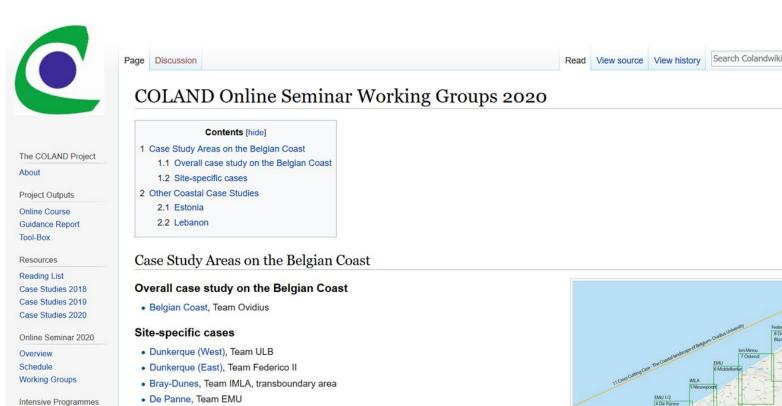


A quick journey through our WIKI



Log in

Q





>>> https://colandwiki.hfwu.de



Mangalia 2018 Tallinn 2019

Naples 2019





Nieuwpoort, Team IMLA

Middelkerke, Team EMU

Middelkerke, Team Ion Mincu



















CO-LAND Educational Resources

....what will remain?

- Lecture recordings with theory, methods + case studies
- An instructional design that can be reused
- A case study template transferable to any landscape context
- Templates for evaluation and assessment
- 70 documented coastal case studies
- Institutional knowledge and staff capacity

All will be soon available under >>>>

https://colandwiki.hfwu.de/index.php?title=Output 1 - The COLAND Online Course






















Co-funded by the Erasmus+ Programme of the European Union



Highlights from our CO-LAND Intensive Study Programmes

























First-hand observation



























First-hand observation





Tallinn, Estonia, 2019























First-hand observation



























Citizen involvement



























Citizen involvement



























Citizen involvement



























Collaborative transformation



























Local knowledge networks



























Local knowledge networks





Pozzuoli, Italy, 2019























Public outreach



























International group work



























Train presentation + language skills

























Train presentation + language skills



























Intercultural experience



























Seeding innovative ideas




























Dissemination and publication









>>> soon available online and in print















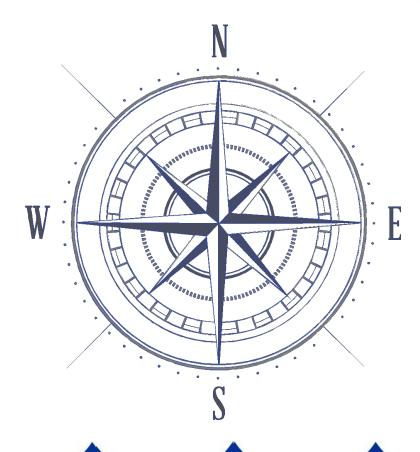






C

Project Outputs: Guidance Report + CO-LAND Toolbox
























CO-LAND Guidance Report









1. INTRODUCTION

- 1.1 Objectives of the present report 3
- 1.2 Project background 3
- 1.3 Structure of the report 4

A. THE INNOVATIVE TEACHING APPROACH AND METHODOLOGY

2. DIMENSIONS OF CURRICULUM INNOVATION

- 2.1 Bridging scales by integrating planning and design 14
- 2.2 Broadening horizons by integrating academic disciplines 16
- 2.3 Working across institutional and national boundaries 18
- 2.4 Including community and stakeholder perspectives 19
- 2.5 Digitalisation as a driver of system change in higher education 20
- 2.6 Academic and curricular integration 21

3. METHODS FOR TEACHING INTEGRATED PLANNING AND DESIGN

- 3.1 The constructivist learning theory 30
- 3.2 The integrated planning and design framework 32
- 3.3 Blended learning in academic education 33





















CO-LAND Guidance Report





- B. THE CASE OF COASTAL LANDSCAPES: FROM SPATIAL CHALLENGE TO CURRICULUM DESIGN
- GLOBAL RELEVANCE OF THE TOPIC -MAJOR ISSUES AND CHALLENGES (SDGS)
- 5. COASTAL LANDSCAPES
 AS A RESEARCH MATTER
- 6. COASTAL LANDSCAPES
 AS AN ACADEMIC DISCIPLINE
- 6.1 Learning Aims/Learning Objectives and Learning Outputs 48
- 6.2 Syllabus structure 49
- 6.3 Main lectures 52
- C. THE IMPLEMENTATION
 AND DISSEMINATION PROCESS
- 7. ONLINE: DEVELOPING THE SEMINAR
- 7.1 Target groups 70
- 7.2 Preparing the course and the virtual learning environment 72
- 7.3 Implementing the teaching and learning activities 73
- 7.4 Exam, assessment and grading 74

8. ON-SITE: ORGANISING INTENSIVE STUDY PROGRAMMES

- 8.1 Participants and involved people 76
- 8.2 Preparing the workshop 84
- 8.3 Implementing the activities 8
- 8.4 Outputs and results, grading 8

9. MONITORING AND EVALUATION

- 9.1 Definitions and implementation 76
- 9.2 Quality objectives and indicators 84
- 9.3 Evaluation elements and process 85
- 9.4 Evaluation results (exemplary) 87

10.DISSEMINATION OF PROJECT RESULTS

- 10.1 Definitions 76
- 10.2 Objectives: preliminary actions and dissemination plan 84
- 10.3 Methodology 85
- 10.4 Exploitation and follow-up 87

11.CONCLUSIONS / FOLLOW-UPS

- 11.1 Lessons learned from the Co-Land project 76
- 11.2 Expected effects / impacts 84
- 11.3 Future developments 85

12.ANNEX























CO-LAND Toolbox





Online Toolbox:

- Online resources
- 10 steps
- Wiki format

















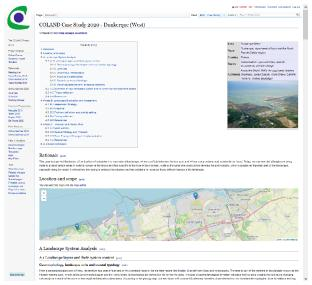






CO-LAND Toolbox







Online Toolbox:

- Step: Methods for teaching integrated planning and design
- 2. Step: Online: developing the seminar
- 3. Step: On-site: Organising intensive study programmes
- Step: Starting the process
- 5. Step: Creating communities of learners
- 6. Step: Facilitating critical thinking and discussion
- 7. Step: Assessment
- 8. Step: Monitoring and evaluation
- 9. Step: Dissemination project results
- 10. Step: Best practices

















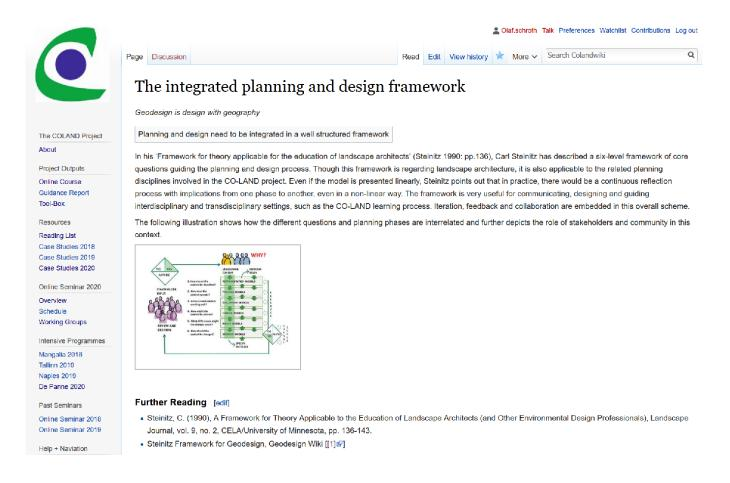






CO-LAND Toolbox





Online **Toolbox:**

Short "takeaway" messages and visualizations

- 1. title
- 2 intro
- abstract
- main text
- diagrams/ visualisation
- 6. further reading/links

https://colandwiki.hfwu.de/index.php?title=Output 2 - Toolbox

(under construction)























Moving to our parallel sessions



14 50 – 15 20: Moderated parallel sessions		
Α	Teaching across institutional boundaries	Ellen Fetzer, Gabriel Pascariu
В	Enhancing meaningful learning in virtual teams	Friedrich Kuhlmann, Olaf Schroth
С	Coastal landscapes as a global challenge	Didier Vancutsem, Igor Sirodoev
D	Integrated planning + design for coastal landscapes	Ingrid Schegk, Jeroen de Vries Gabriel Pascariu Antonio Ascierno

- >>> Please add the ID of your session to your name
- >>> Moderators will start with a short input
- >>> Get engaged in discussion and dialogue

Parallel sessions will close again at 15 20.
























Session A

Teaching across institutional boundaries

Moderation:

Ellen Fetzer (HfWU)


























A quick round of introductions

- please share your microphones and webcams
- briefly introduce yourself and why you are interested in this topic



























Innovation by integrating strategic goals: What we have tried to achieve

























Unfortunately, also the challenges are integrated....























Questions for our discussion



- 1. Where do we see the wider benefits of international cooperation?
- 1. What is the **role of digitalisation** in this context? Do we see this differently now, with the COVID-19 experience?
- 1. Which **support structures** are required for successful cooperation across institutional boundaries?



























Session B

Enhancing meaningful learning in virtual teams

Moderation:

Friedrich Kuhlmann (EMU) and Olaf Schroth (HSWT)
























A quick round of introductions

- please share your microphones and webcams
- briefly introduce yourself and why you are interested in this topic









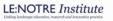












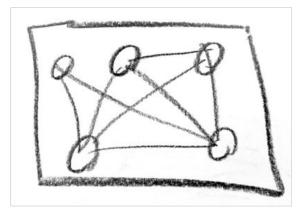


Different kinds of teams

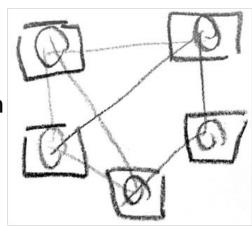





The physical team



The virtual team simulating the physical team



The hybrid team

























Approaches to learning in virtual teams



Didactic concepts

- Blended learning
- Community of learners
- Learner-based teaching

Didactic tools

- Group work
- Online submissions
- Peer-review



thank you very much for your great contributions

Technical solutions

- Learning platforms: Moodle, Blackboard, Ilias, Wiki
- Messenger services: WhatsApp, Telegram

Building up virtual teams

- Online collaborative tools: GoogleDocs, Mural, Miro
- Video conferencing tools: Zoom, MS Teams, BigBlueButton, WebEx
- Online quizzes and educational games























Barriers and Challenges



Observation: Increasing segregation of well-organised students and disadvantaged students

Technical barriers

- Poor internet connection among students
- Lack of adequate hardware among students

Legal barriers

- Data privacy
- License issues

Social barriers

- Anonymity (empty icons...)
- Lack of informal interaction
- therefore lack of motivation

We need: New social skills in the online world

























Questions for our discussion



- 1. In which way has Covid-19 been a catalyst for learning and working in virtual teams
- 1. Do you think virtual team working will endure after the Covid-19 crisis?
- 1. How to develop didactical approaches which overcome the aforementioned barriers?
- 1. Does this call for an approach which blends online and onsite learning?
























Session C

Coastal landscapes as a global challenge

Moderation:

Didier Vancutsem (ULB) and Igor Sirodoev (Ovidius)
























A quick round of introductions

- please share your microphones and webcams
- briefly introduce yourself and why you are interested in this topic




















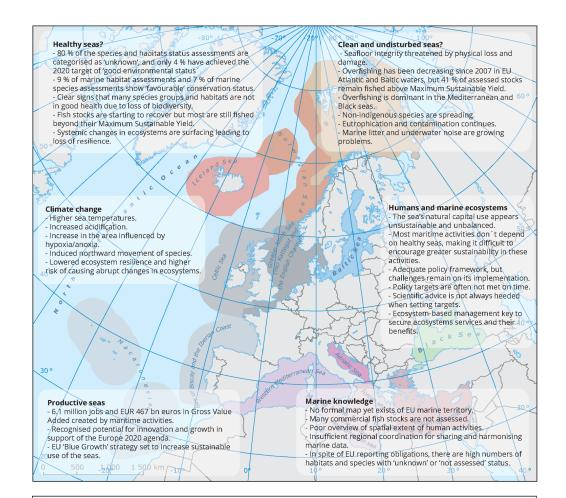






Coastal Landscapes: combination of challenges





Ecosystems of Europe's coastal areas and seas significantly altered by centuries of human exploitation:

Human-induced change in marine ecosystems has greatly increased in the past 60 years: busier places, driven by technological advances and society's increasing demand for food, energy and other resources.

- pressures from fishing,
- pollution from land and sea sources,
- dense coastal urban development and tourism,
- damage to the sea floor by oil platforms,
- energy transmission lines and mining activities,
- the spread of non-indigenous species, especially by shipping.

All these impacts likely to be made worse by climate change.

Source: EEA 2015

Regional seas surrounding Europe and the multiple challenges towards achieving sustainability















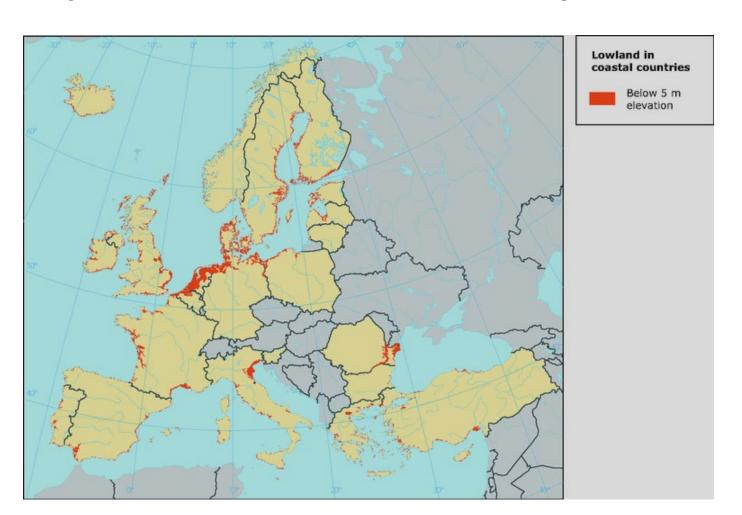






Our Coastal Landscapes face huge challenges: expected sea level rise in Europe





European coastal lowlands most vulnerable to sea level rise in: "The changing face of Europe's coastal regions" 4B4896CD-CDE2-4477-ABAE-16AB92E38854

Source: EEA 2019






















Questions for our discussion



1. Which **priorities** should we focus when we are facing coastal challenges?

1. Which **policies and actions** needed to address global challenges?

1. Which **interventions** to be proposed and how to implement within which time horizon?

























Session D

Integrated planning + design for coastal landscapes

Moderation:

- D.1 Jeroen de Vries (LNI) and Antonio Acierno (UNINA)
- D.2 Ingrid Schegk (HSWT) and Gabriel Pascariu (UAUIM)
























Welcome to all

- please share your webcams and...
- switch on your microphone only if you are speaking









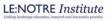












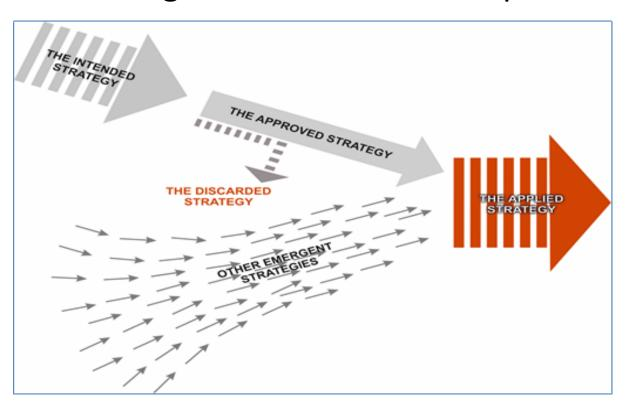






Integrated planning and design means:

- Connecting stakeholders and communities
- Connecting issues and objectives
- Connecting methods and techniques



























Maritime

NPOs -NGOs

Investors

Tourists

Authorities & Government

Cross border cooperations



POWER

Industry

Environmental partners

Scientists

Community

Students -Educational

Marine occupations

Land owners

Source:

CO-LAND, Wiki, Bray Dunes (F/B), 2020,

Authors:

Wasiliki Moreno, Arati Uttur, Raphaela Roming, Ho Ching Leung, Anna Fernanda Volken, Anca Strugariu.

IMPORTANCE







organizations















→ Extreme scenario





→ Sustainable scenario





Sources: https://www.wikidata.org/wiki/Q391365, https://www.cleanpng.com/

Source:

CO-LAND, Wiki, Bray Dunes (F/B), 2020, Authors:

Wasiliki Moreno, Arati Uttur, Raphaela Roming, Ho Ching Leung, Anna Fernanda Volken, Anca Strugariu.



















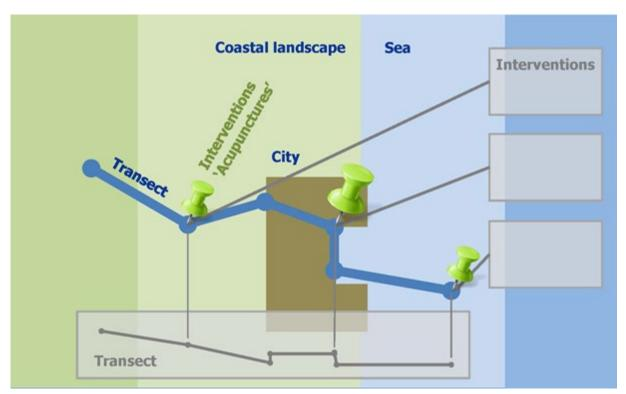








- Bridging disciplines
- Bridging institutional and national borders
- Bridging scales: local solutions for global challenges













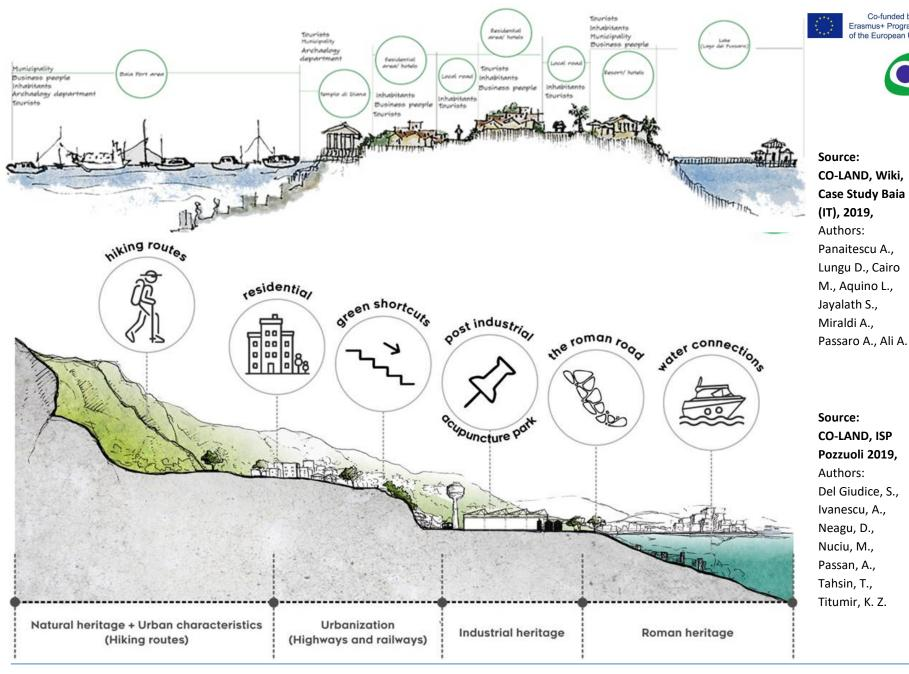
































Co-funded by the

Erasmus+ Programme

of the European Union























Questions for our discussion



1. What are the most important **skills** for integrated coastal planning and design?

1. What are the most important aspects in the process of integrated coastal planning and design?

1. What are good practice **examples** for integrated coastal planning and design?
























C

Conclusions and Outlook

Hybrid Intensive De Panne end of September 2020 http://www.coland.eu

LNI Gdańsk Competition
Port Island starts October 1
https://forum.ln-institute.org





























Thank you for your attention

