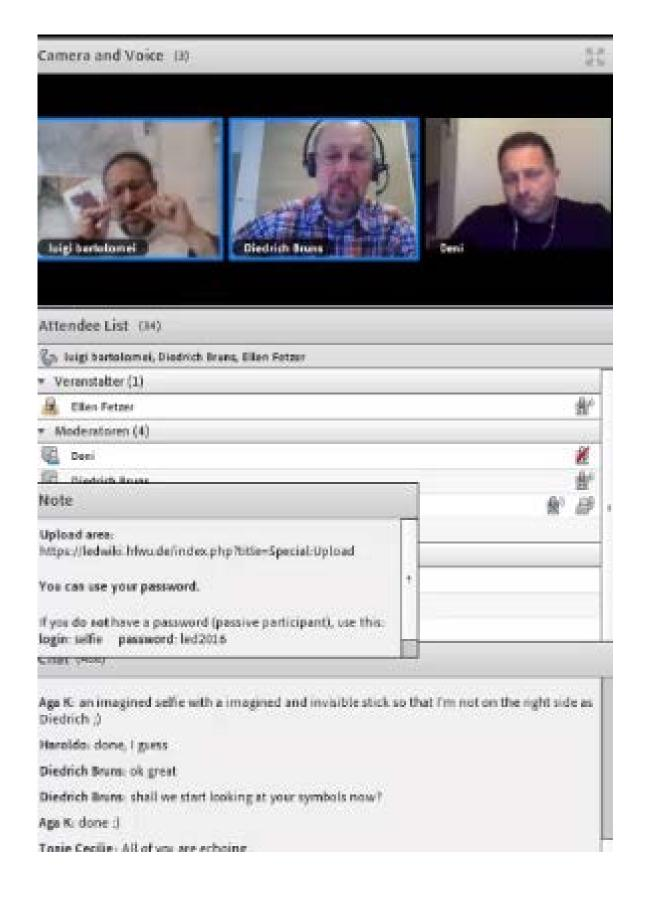



LED project | structure

Online course March- June 2018



Intensive Program 24. June – 3. July 2018
























































Traditions - Easter festival

New trends - Riczu Imre bike championship




































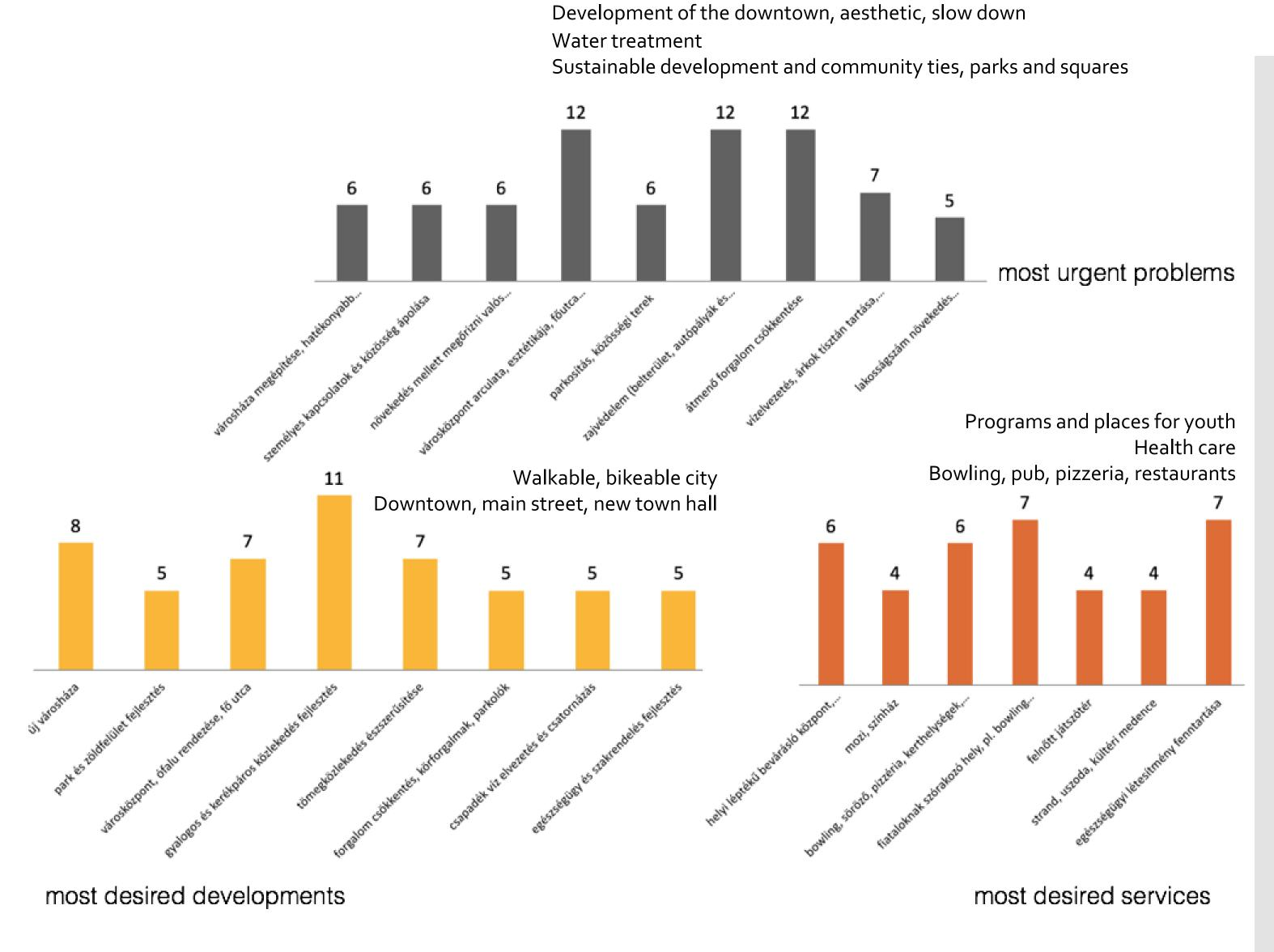








Integrated urban development strategy



Source: Integrated Development Strategy of Törökbálint 2017







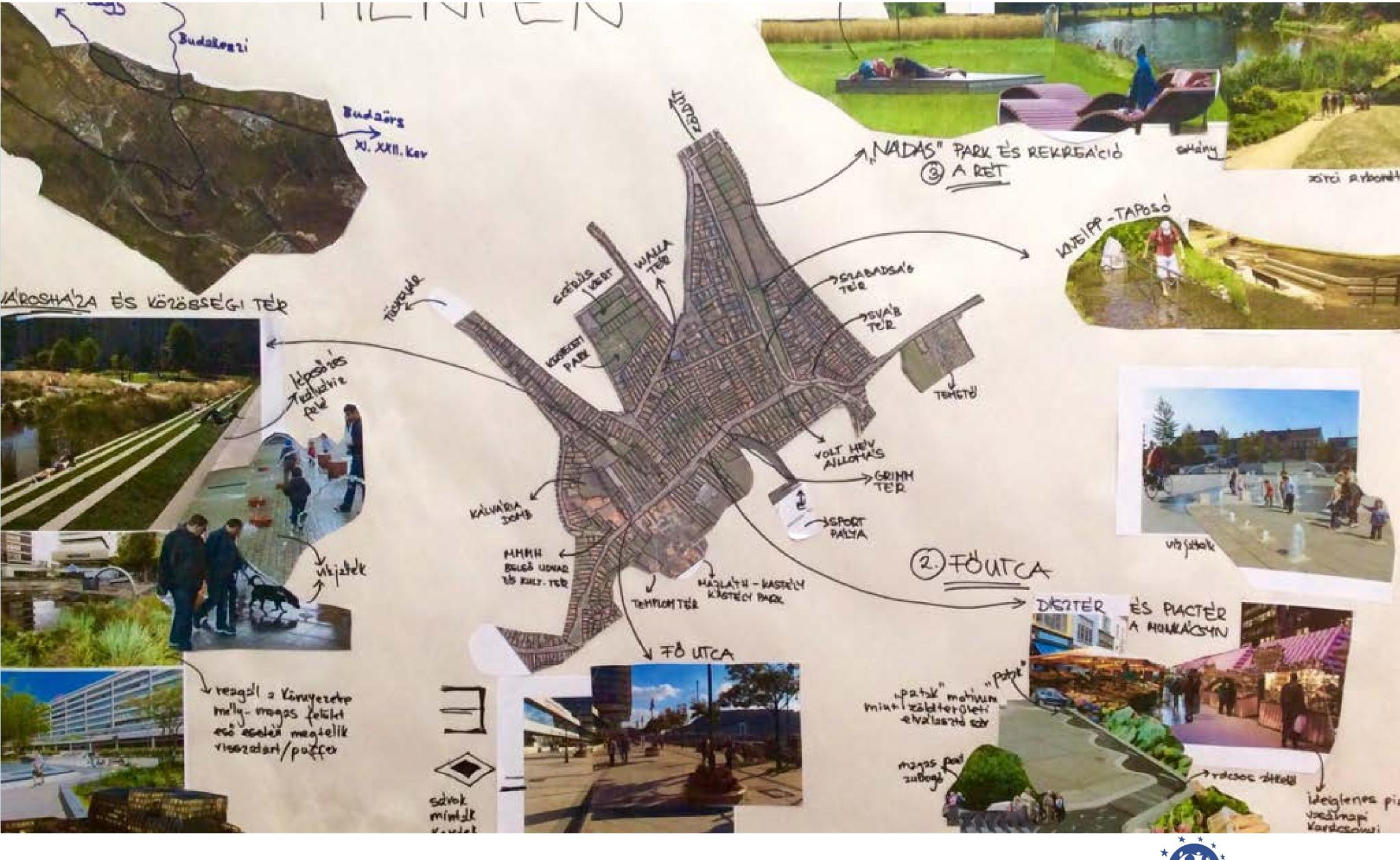






























Solution? | Open dialogue!

Art festival and Urban Walk activate future spaces






















E Landscape
Education for
Democracy

Solution? | Open dialogue!

Art festival and Urban Walk activate future spaces


























E Landscape
Education for
D Democracy

Solution? | Open dialogue!

Art festival and Urban Walk activate future spaces

























Landscape
Education for
Democracy

Solution? | Open dialogue!

Public Space Development Day more than a public forum



- 1. ÚJ KÖZPARK
- 2. ÚJ FŐTÉR
- 3. ÚJ RENDEZVÉNYTÉR ÉS VÁROSHÁZA























E Landscape
Education for Democracy

Solution? | Open dialogue!

Public Space Development Day more than a public forum



TERVEZÉSI SZEMPONTOK

- Gyalogos főtér és korzó kialakítása
- Terepszintek kezelése, belső területek használhatóságának javítása >> egységes térfolyam
- Főúttól való elválasztás, lehatárolás
- Buszmegálló környezetének rendezése
- Várakozó, tartózkodó felületek kialakítása
- Vendéglő teraszának védett kialakítása
- Zöldfelületek növelése
- •Egységes arculat és jó minőségű burkolatok kialakítása























E Landscape
Education for
D Democracy





Solution? | Open dialogue!

Public Space Development Day more than a public forum























E Landscape
Education for
D Democracy

HOW CAN YOU HELP US? CONTINUE THE DIALOGUE!

PLANNING AND DESIGNING THE INTENSIVE 06. FEBRUARY 2018





















WHAT IS THE ROLE OF THE URBAN CHARACTER IN

- 1. CREATING IDENTITY?
- 2. KEEPING YOUTH IN THE CITY?
- 3. FOSTERING LOCAL ECONOMY?



TÖRÖKBÁLINT

TELEPÜLÉSKÉPI ARCULATI KÉZIKÖNYV

This **urban character** study focuses on a number of key areas located within the settlements and describes them from the perspective of place identity and atmosphere.



















E Landscape
Education for Democracy

Structure of the intensive Program

2016. Zingonia

2017. Kassel

2018. Törökbálint



Interview and walk







Analyze and evaluate



Partner with locals



Joint vision



Community design







Norwegian University of Life Sciences











24. June – 3. July 2018

Intensive Program and Streets | Squares | Törökbálint

25.06.2018 10.00 TÖRÖKBÁLINT AND THE SUBURB PRESENTATIONS

25.06.2018 18.00 Street impressions – opening of the exhibition

28.06.2018. 17.30
HOW SHOULD THE STREETS AND SQUARES LOOK LIKE?
DESIGN WITH THE COMMUNITY

2018.06.29-2018.07.01. FINALIZING IDEAS AND COLLABORATION PROPOSALS

26.06.2018
WALK AND INTERVIEW WITH THE LOCALS

2018.06.27.

ANALYZE AND COMING UP
WITH FIRST IDEAS

2018.07.02. 17.00 Streets | Squares | Törökbálint FINAL PRESENTATION


















Streets | Squares | Törökbálint Program serial



25.06.2018 10.00 MMMH FESTETICS TEREM

TÖRÖKBÁLINT AND THE SUBURB

Hungarian-English presentations about the phenomena of suburban towns and its social processes, Törökbálint in the suburb and its urban development vision



- → dr. Schneller István the suburbanization of the area around Budapest. Szent István Egyetem.
- → Kocsis János Balázs social transformations in the suburb Budapesti Műszaki Egyetem.
- → Niklasz László Törökbálint in the suburb. Urban development ambitions and visions.

















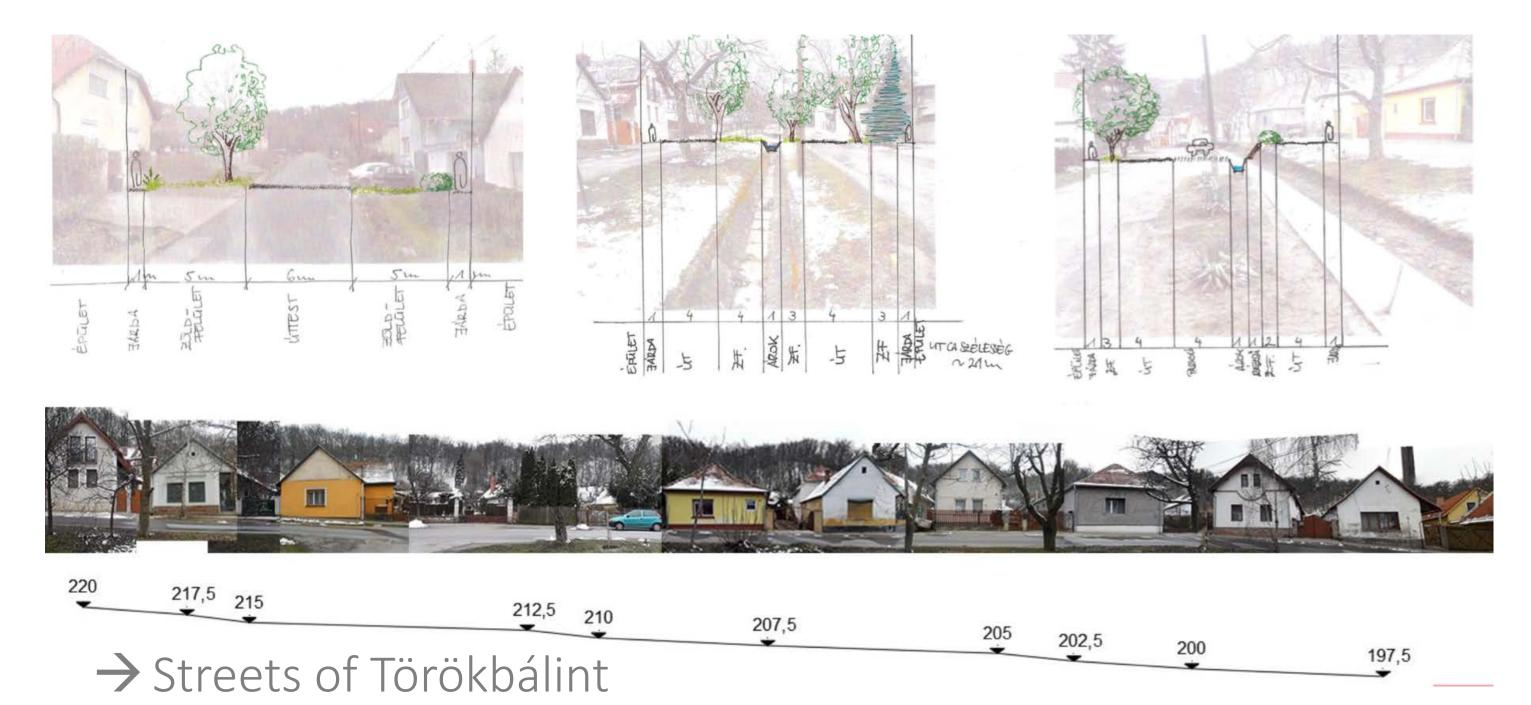
Streets | Squares | Törökbálint Program serial



25.06.2018 18.00 MMMH Majláth terem

STREET IMPRESSIONS EXHIBITION OPENING

Exhibition of the landscape architecture students from the Szent István Egyetem



- → oldtown: Felsővár utca,
 - → General residential areas: Arany János utca,
 - park: Géza fejedelem útja
- → 19. March: analyses
- → 8. Mai: working on proposals

















Streets | Squares | Törökbálint Program serial



26.06.2018 SQUARES, STREETS

WALK AND INTERVIEW WITH THE LOCALS

Streets and squares of Törökbálint through the eyes of the locals



- → Horizontal themes: economy, community, culture, youth, environment
- → Highlights:
 - > Városháza mögötti tér (new square behind the town hall
 - → Szérűskert (open space and festival area)
 - → Géza fejedelem útja menti zöldfelületek (new park)
 - → Tópark (private area around a lake)

















Streets | Squares | Törökbálint Program serial



28.06.2018 17.30 MMMH MAJLÁTH TEREM

HOW SHOULD THE STREETS AND SQUARES LOOK LIKE?

Design with the community



- → 1, 5 hour community design event, open for the community
 - → Introducing first ideas and analyses
 - → Feedback session, sharing further ideas
 - → Collaborative design

















Streets | Squares | Törökbálint Program serial



02.07.2018 17.00 MMMH Majláth terem

Streets | Squares | Törökbálint

Final presentation



> Introducing ideas and proposals for the community



















24. June – 3. July 2018

Intensive Program and Streets | Squares | Törökbálint

25.06.2018 10.00 TÖRÖKBÁLINT AND THE SUBURB PRESENTATIONS

25.06.2018 18.00 Street impressions – opening of the exhibition

28.06.2018. 17.30
HOW SHOULD THE STREETS AND SQUARES LOOK LIKE?
DESIGN WITH THE COMMUNITY

2018.06.29-2018.07.01.
FINALIZING IDEAS AND
COLLABORATION PROPOSALS

26.06.2018
WALK AND INTERVIEW WITH THE LOCALS

2018.06.27.
ANALYZE AND COMING UP
WITH FIRST IDEAS

2018.07.02. 17.00 Streets | Squares | Törökbálint FINAL PRESENTATION



















E Landscape Education for Democracy

Törökbálint IP

24. June – 3. July 2018

where old meets new, where work is fun!

















